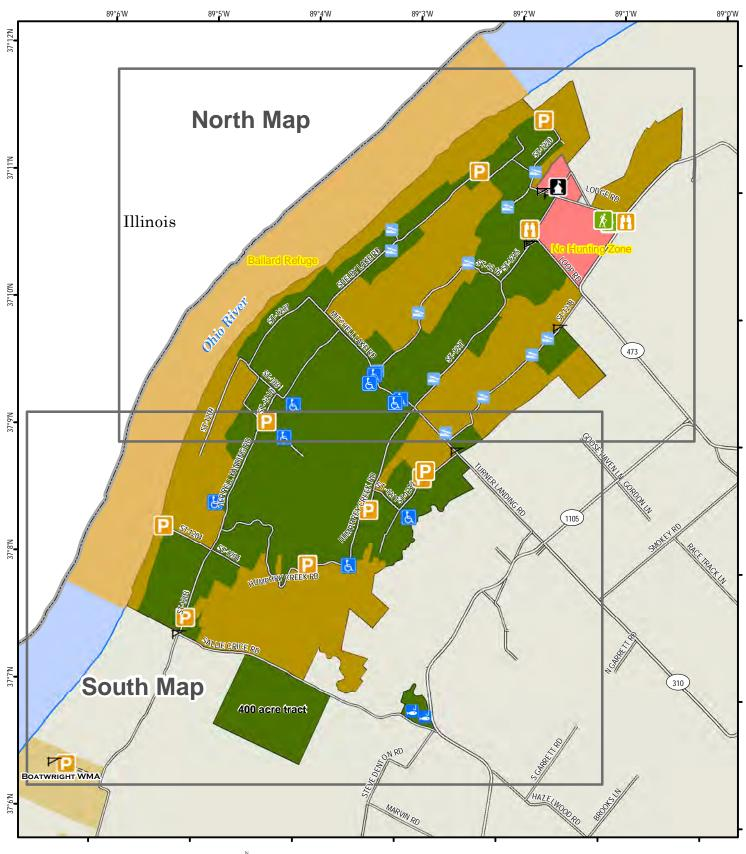
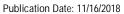
Ballard Wildlife Management Area Index Map





A map legend and additional information are provided on PDF pages that accompany this map.









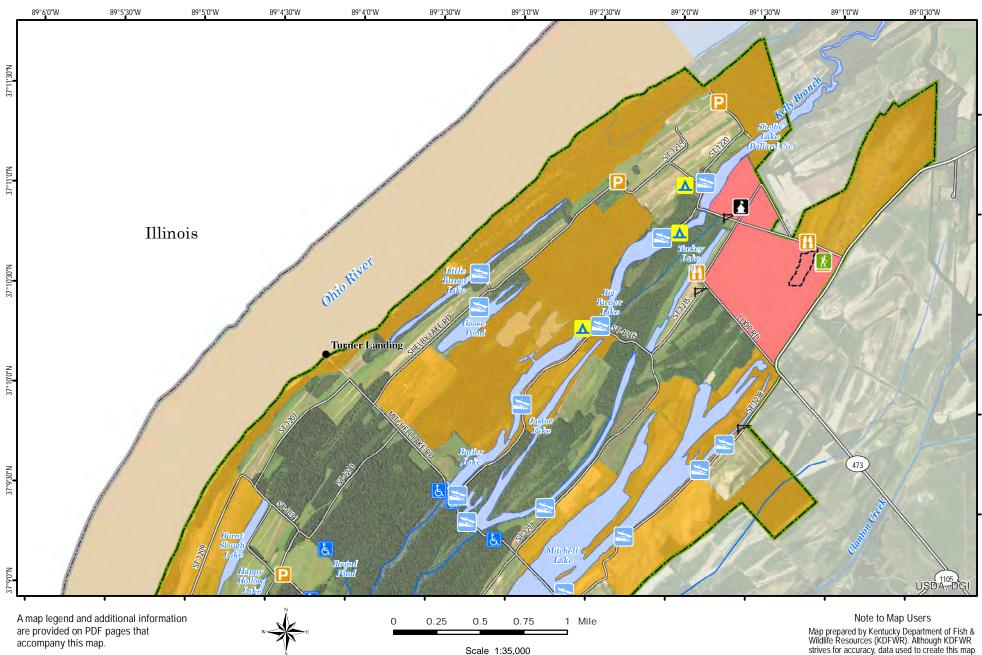


Note to Map Users

Map prepared by Kentucky Department of Fish & Wildlife Resources (KDFWR). Although KDFWR strives for accuracy, data used to create this map are from a variety of sources and dates; as such, KDFWR makes no representations regarding the accuracy or fitness for use of the information furnished herein.

Ballard Wildlife Management Area - North





Publication Date: 11/19/2019 Imagery from Farm Service Agency 2018

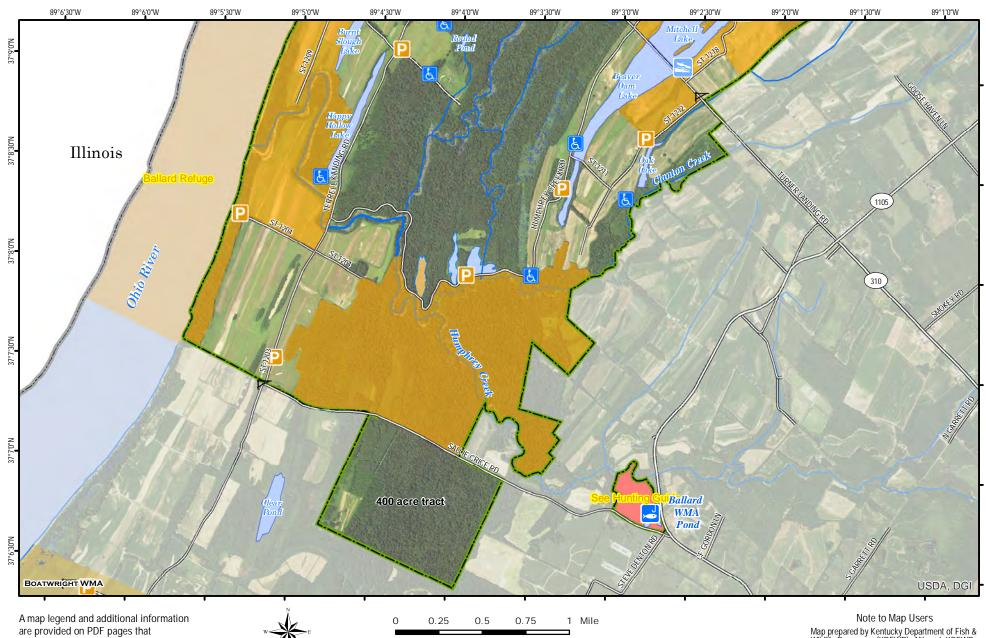




Map prepared by Kentucky Department of Fish & Wildlife Resources (KDFWR). Although KDFWR strives for accuracy, data used to create this map are from a variety of sources and dates; as such, KDFWR makes no representations regarding the accuracy or fitness for use of the information furnished herein.

Ballard Wildlife Management Area - South





accompany this map.

Publication Date: 11/19/2019 Imagery from Farm Service Agency 2018





Scale 1:35,000





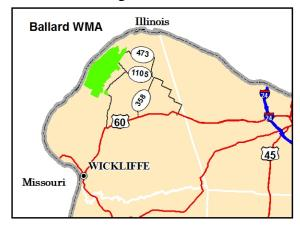
Map prepared by Kentucky Department of Fish & Wildlife Resources (KDFWR). Although KDFWR strives for accuracy, data used to create this map are from a variety of sources and dates; as such, KDFWR makes no representations regarding the accuracy or fitness for use of the information furnished herein.

Ballard WMA Information

Public Hunting Area Location



Regional Locator



WMA Overview

Location & Size: Ballard County, 8,015 acres

Contact: (270) 224-2244

Elevation: minimum 286 feet, maximum 367 feet. **Entrance GPS coordinates**: Latitude N 37.18212,

Longitude W -89.02707

Area Habitat: mostly wetland: open land 27%, forest 28%, wetland 39%, open water 6%.

Directions & Description:

Thirty miles west of Paducah, on Ohio River. From Paducah take US 60 for 17 miles to LaCenter, take KY 358 north 5.6 miles to KY 1105. Turn west through Bandana, follow KY 1105 to KY 473. Travel 6 miles to Lodge Road. Several roads within area.

Sloughs and agricultural bottomlands, some hardwood stands. Wintering bald eagles, eagle nests. Fishing in 11 lakes on area.

Special regulations for hunting and fishing. The 400-acre tract located south of Sallie Crice/Terrell Landing Road (formerly the Ballard Hunting Unit) falls under Boatwright WMA Olmsted and Peal Unit hunting regulations. Fee, advance application required of deer, waterfowl hunters. Write, email or call Kentucky Department of Fish and Wildlife Resources for additional information.

Area closed Oct. 15-March 15. Owned by Kentucky Department of Fish and Wildlife Resources.

Online Resources

Public Hunting Area users must abide by the Kentucky hunting, trapping, and fishing regulations. It is incumbent on persons using Public Hunting Areas to become familiar with these regulations. Kentucky Department of Fish & Wildlife Resources provides these regulations on our Web site at fw.ky.gov or by calling 1-800-858-1549.

Wildlife Management Area Map Notes & Legend

NOTE TO MAP USERS:

Small Boat Ramp Large Boat Ramp State Park Office

For most WMA maps the landscape is depicted using a combination of elevation contours, hillshading and a green tint indicating woodland areas that is derived from satellite imagery. On WMAs that are relatively small or have a history of surface mining aerial photography is used.

WMA Map Legend A **WMA Boundary** WMA Office Populated Place Information Kiosk Aerial photograph ---- Kentucky Boundary Other Public Hunting Areas Check station Interstate Highway Area Off Limits Mobility-impaired Hunting Site Kentucky Parkway 16 Trailhead No Hunting ──── U.S. Highway Horseback Trailhead Seasonally Restricted Access =169= State Highway Named Road Local Road Parking Lot Ė Mobility Impaired Hunting Area Picnic Area 3 Primitive Hunting Only ==4596 Forest Service Road Foot Traffic Only A A Restrooms ---- Active Railroad M Open Water Wildlife Viewing Site ---- Abandoned Railroad ķτ Wetland ----- Federal Recreation Trail Interpretive Site Woodland H Retriever Training Site ===== WMA Road Gate ----- WMA Foot Trail Δ Campground – – WMA Horse Trail +†+ Cemetery • • • Gas Pipeline Corps of Engineers Office =:=:= Powerline Waterfowl Blind Rivers and Streams **Shooting Range** Dam **Established Bank Access** Trout Waters Fishing Pier Elevation Contour Carrydown Launch