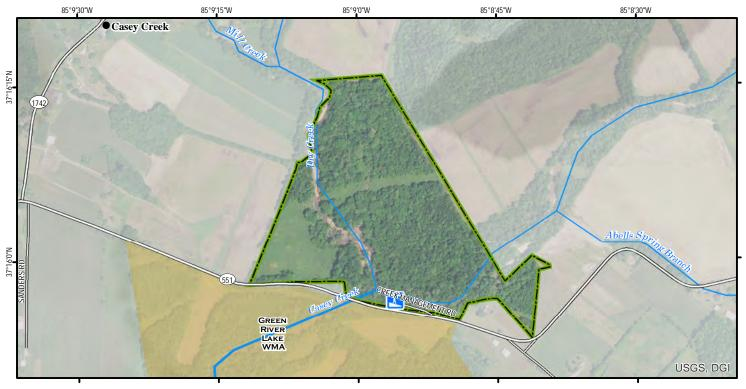
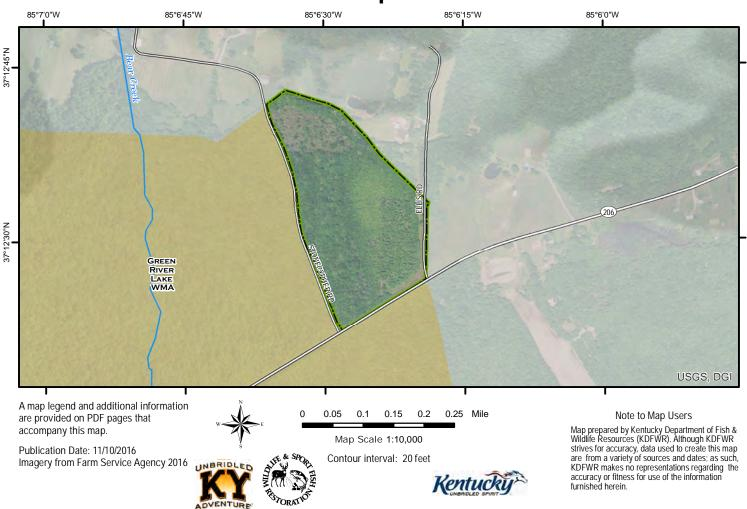
## Dennis-Gray Wildlife Management Area Map 1





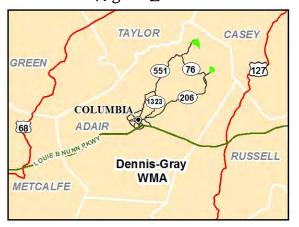
Dennis-Gray Wildlife Management Area Map 2



# Dennis-Gray WMA Information



Regional Locator



### WMA Overview

Location & Size: Adair County, 102 acres. Contact: (270) 465-5039 Elevation: minimum 702 feet, maximum 748 feet. Entrance GPS coordinates: Latitude N 37.26586, Longitude W -85.15066 Area Habitat: mostly forest: open land 13%, forest 88%, wetland 0%, open water 0%.

#### **Directions & Description:**

The WMA consists of two separate tracts, each borders Green River Lake WMA. Access to the northern tract is off KY 551, three miles north of the KY 551/KY 76 intersection; the southern tract is accessed by KY 206 one mile east of the KY 206/KY 76 intersection. Canoe access is available at Casey Creek on the Northern Tract.

For Quota Hunts, the check in station is at Green River Lake WMA office, 1100 County Park RD, Campbellsville, KY.

Dennis-Gray WMA is owned by Ky. Dept. Fish and Wildlife Resources.

### Onlíne Resources

Public Hunting Area users must abide by the Kentucky hunting, trapping, and fishing regulations. It is incumbent on persons using Public Hunting Areas to become familiar with these regulations. Kentucky Department of Fish & Wildlife Resources provides these regulations on our Web site at <u>fw.ky.gov</u> or by calling 1-800-858-1549..

# Wildlife Management Area Map Notes & Legend

#### NOTE TO MAP USERS:

For most WMA maps the landscape is depicted using a combination of elevation contours, hillshading and a green tint indicating woodland areas that is derived from satellite imagery. On WMAs that are relatively small or have a history of surface mining aerial photography is used.



- 🛬 🛛 Large Boat Ramp
- M State Park Office