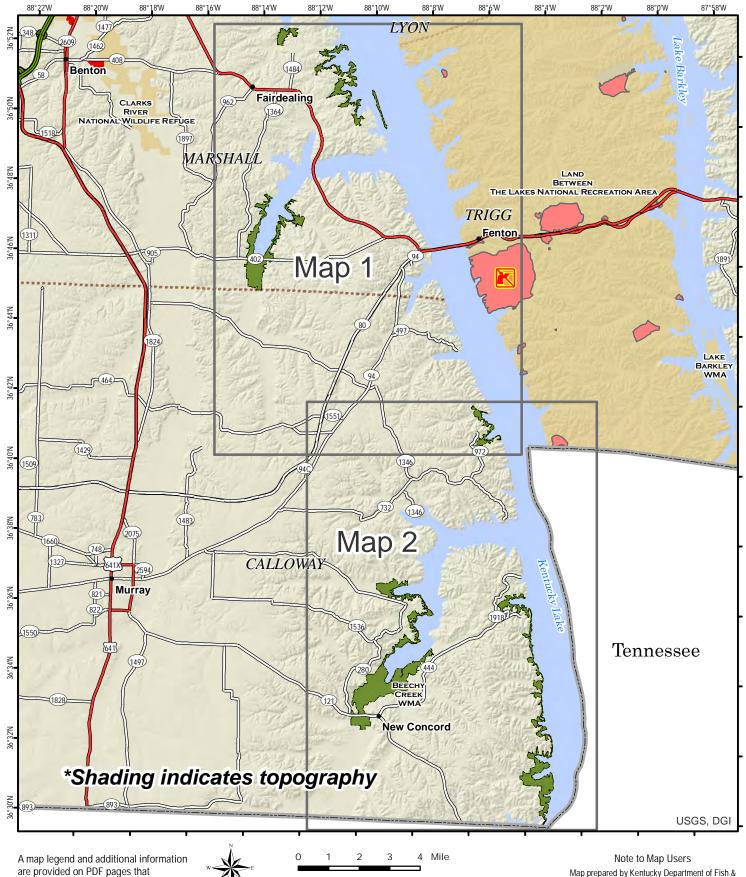


Kentucky Lake Wildlife Management Area Index Map





Scale 1:200,000

Publication Date: 11/18/2016

accompany this map.



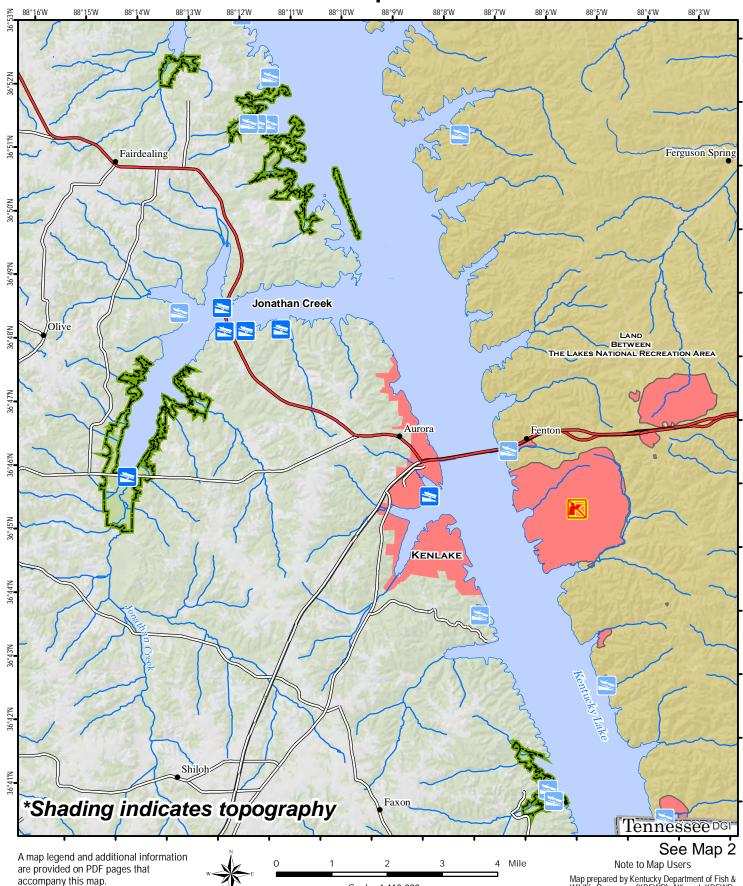


Map prepared by Kentucky Department of Fish & Wildlife Resources (KDFWR). Although KDFWR strives for accuracy, data used to create this map are from a variety of sources and dates; as such, KDFWR makes no representations regarding the accuracy or fitness for use of the information furnished herein.



Kentucky Lake Wildlife Management Area Map 1





Scale 1:110,000

Publication Date: 11/18/2016 Land Classification from National Land Cover Database 2011



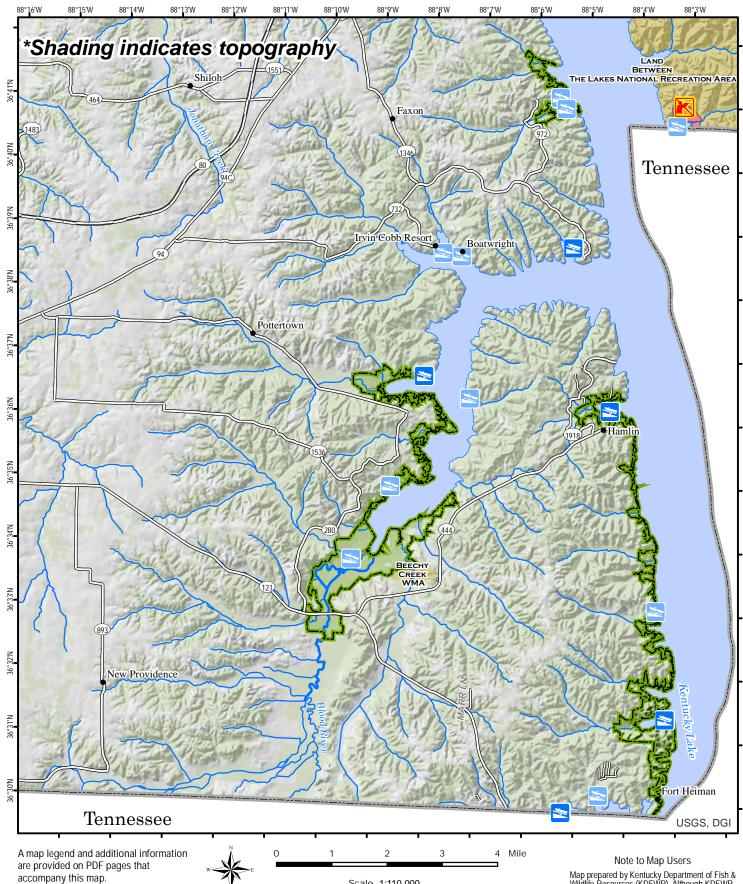




Map prepared by Kentucky Department of Fish & Wildlife Resources (KDFWR). Although KDFWR strives for accuracy, data used to create this map are from a variety of sources and dates; as such, KDFWR makes no representations regarding the accuracy or fitness for use of the information furnished herein.

Kentucky Lake Wildlife Management Area Map 2 See Map 1





Scale 1:110,000

Publication Date: 11/18/2016 Land Classification from National Land Cover Database 2011





Map prepared by Kentucky Department of Fish & Wildlife Resources (KDFWR). Although KDFWR strives for accuracy, data used to create this map are from a variety of sources and dates; as such,

KDFWR makes no representations regarding the accuracy or fitness for use of the information furnished herein.

Kentucky Lake WMA Information

Public Hunting Area Location



Regional Locator



WMA Overview

Location & Size: Calloway & Marshall counties. WMA is 4,044 acres, Kentucky Lake 55,025 acres.

Contact: (270) 753-6913

Elevation: minimum 359 feet, maximum 458 feet. **Entrance GPS coordinates**: Latitude N 36.56329,

Longitude W -88.15765

Area Habitat: mostly wetland: open land 4%, forest

39%, wetland 53%, open water 4%.

Directions & Description:

WMA consists of islands, mud flats and lowlands at back of bays and a narrow strip along much of Kentucky Lake shoreline. Access by boat and several TVA-access points and rural roads. Fishing and boating on Kentucky Lake.

Owned by Tennessee Valley Authority.

Online Resources

Public Hunting Area users must abide by the Kentucky hunting, trapping, and fishing regulations. It is incumbent on persons using Public Hunting Areas to become familiar with these regulations. Kentucky Department of Fish & Wildlife Resources provides these regulations on our Web site at fw.ky.gov or by calling 1-800-858-1549.

Wildlife Management Area Map Notes & Legend

NOTE TO MAP USERS:

Small Boat Ramp Large Boat Ramp State Park Office

For most WMA maps the landscape is depicted using a combination of elevation contours, hillshading and a green tint indicating woodland areas that is derived from satellite imagery. On WMAs that are relatively small or have a history of surface mining aerial photography is used.

WMA Map Legend R **WMA Boundary** WMA Office Populated Place Information Kiosk Aerial photograph ---- Kentucky Boundary Other Public Hunting Areas Check station Interstate Highway Area Off Limits Mobility-impaired Hunting Blind Kentucky Parkway 16 Trailhead No Hunting ── U.S. Highway Horseback Trailhead Seasonally Restricted Access =169= State Highway Named Road Local Road Parking Lot Ė Mobility Impaired Hunting Area Picnic Area 3 Primitive Hunting Only ==4596 Forest Service Road Foot Traffic Only A A Restrooms Active Railroad M Open Water Wildlife Viewing Site +--- Abandoned Railroad ķτ Wetland ----- Federal Recreation Trail Interpretive Site Woodland H Retriever Training Site ===== WMA Road $\overline{}$ Gate ---- WMA Foot Trail Δ Campground – – WMA Horse Trail +†+ Cemetery • • • Gas Pipeline Corps of Engineers Office =:=:= Powerline Waterfowl Blind Rivers and Streams **Shooting Range** Dam **Established Bank Access** Trout Waters Fishing Pier Elevation Contour Carrydown Launch