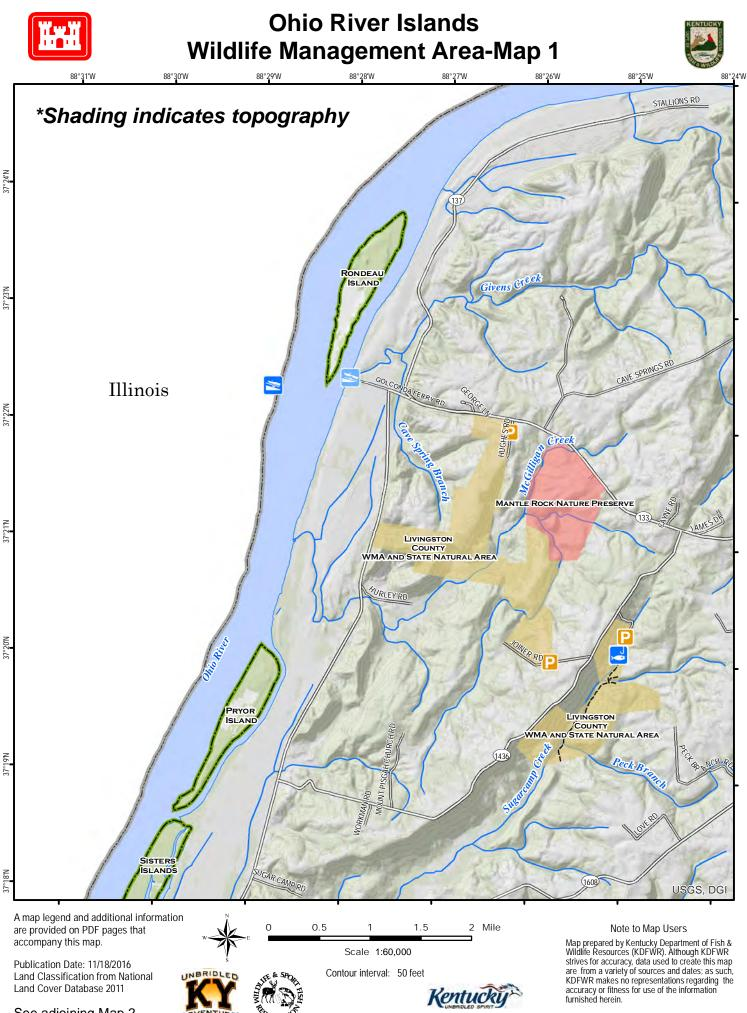
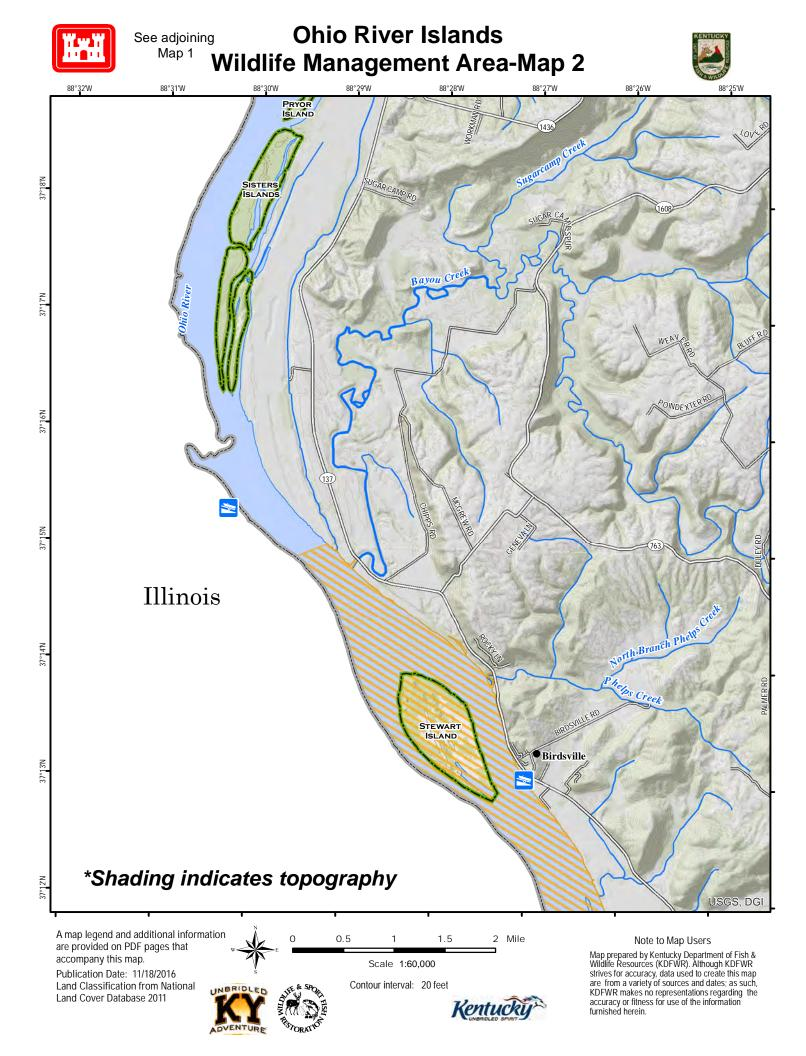


STORAT



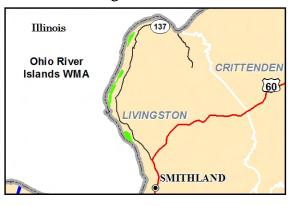
See adjoining Map 2



Ohio River Islands WMA Information



Regional Locator



WMA Overview

Location & Size: Livingston County, 1,264 acres. Contact: (270) 753-6913 Elevation: minimum 302 feet, maximum 347 feet. Entrance GPS coordinate: Latitude N 37.22016, Longitude W -88.45158 Area Habitat: mostly wetland: open land 4%, forest 14%, wetland 75%, open water 8%

Directions & Description:

Ohio River upstream from Smithland Lock and Dam. Stewart (Birdsville) Island and surrounding river area is a waterfowl refuge closed Oct. 15-March 15. Accessed by numerous ramps along Ohio River, including Birdsville Ramp off KY137. Public hunting allowed prior to closure. Twin Sisters, Pryor, Rondeau islands and a large marsh area located between Pryor and Twin Sisters islands provide waterfowl hunting from temporary blinds.

Access to the islands on Kentucky side north islands at Givens Creek Ramp off of Golconda Ferry RD, and south at Birdsville Ramp off of Birdsville RD at KY 137. Roads are accessible off of KY 137, north of Smithland, and on the Illinois side at Davidson Memorial Boat Ramp and Golconda Marina Ramp.

Owned by U.S. Army Corps of Engineers.

Online Resources

Public Hunting Area users must abide by the Kentucky hunting, trapping, and fishing regulations. It is incumbent on persons using Public Hunting Areas to become familiar with these regulations. Kentucky Department of Fish & Wildlife Resources provides these regulations on our Web site at <u>fw.ky.gov</u> or by calling 1-800-858-1549.

Wildlife Management Area Map Notes & Legend

NOTE TO MAP USERS:

For most WMA maps the landscape is depicted using a combination of elevation contours, hillshading and a green tint indicating woodland areas that is derived from satellite imagery. On WMAs that are relatively small or have a history of surface mining aerial photography is used.



- 🛬 🛛 Large Boat Ramp
- M State Park Office