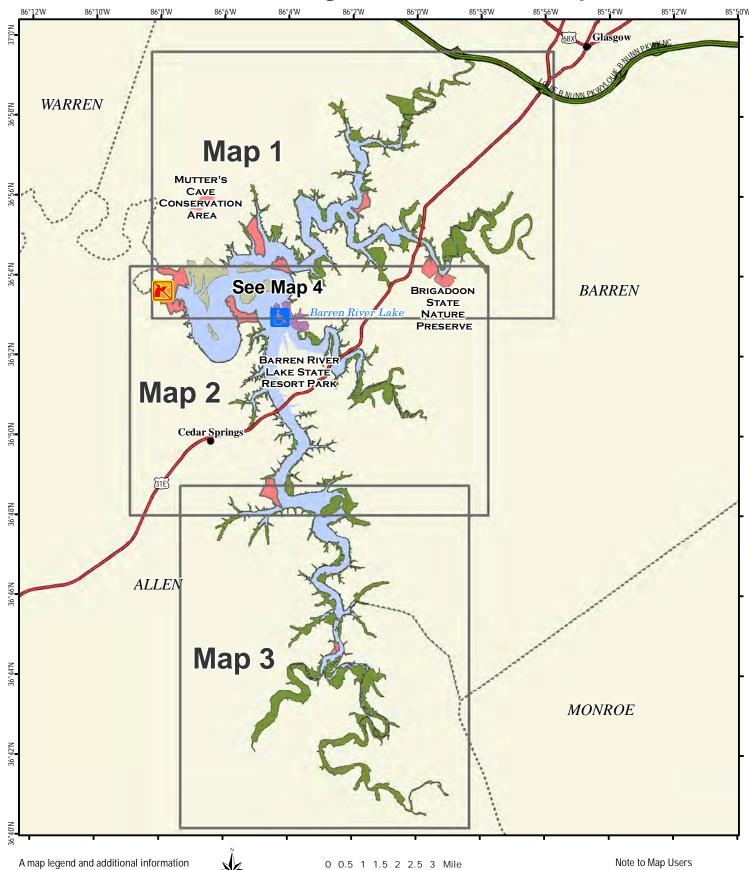


Barren River Lake Wildlife Management Area Index Map





Publication Date: 6/19/2018

are provided on PDF pages that accompany this map.

0 0.5 1 1.5 2 2.5 3 Mile

Scale 1:175,000

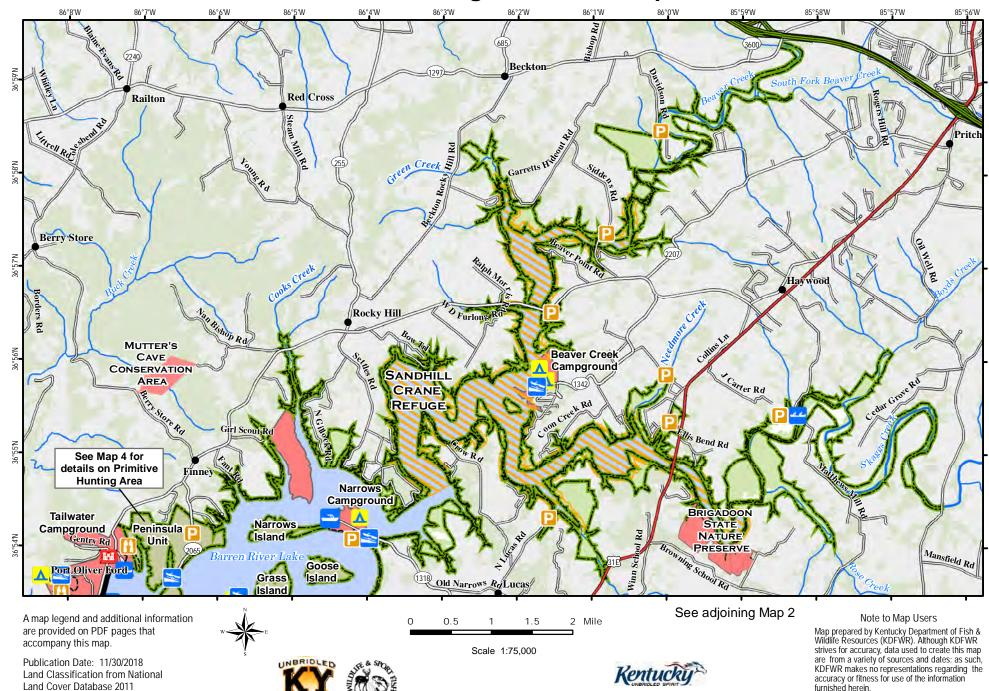


Map prepared by Kentucky Department of Fish & Wildlife Resources (KDFWR). Although KDFWR strives for accuracy, data used to create this map are from a variety of sources and dates; as such, KDFWR makes no representations regarding the accuracy or fitness for use of the information furnished herein.



Barren River Lake Wildlife Management Area Map 1







Publication Date: 11/30/2018

Land Cover Database 2011

Land Classification from National

Barren River Lake Wildlife Management Area Map 2

See adjoining Map 1

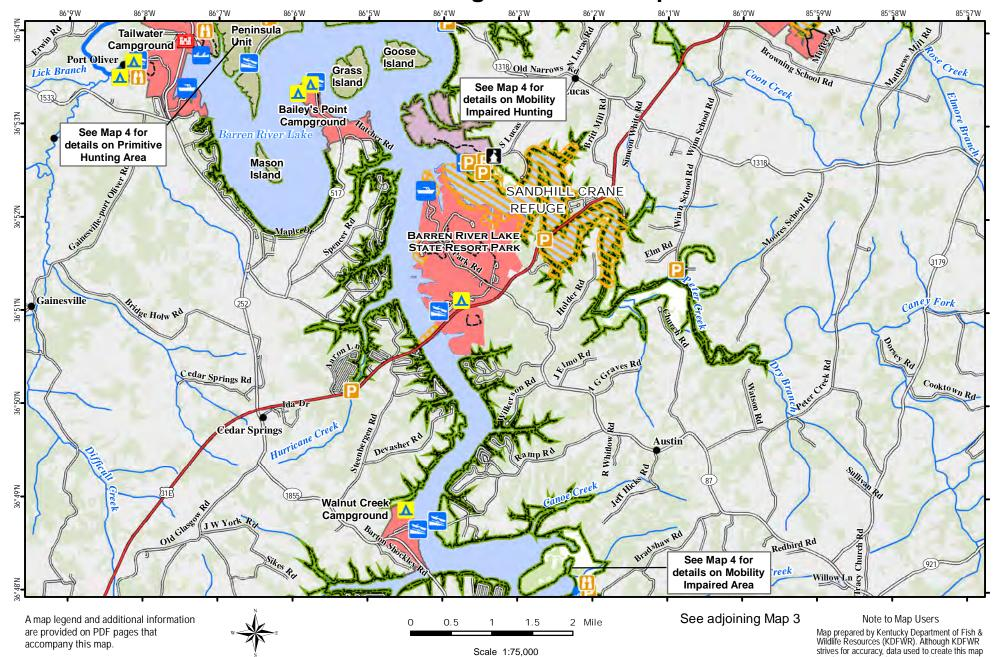


are from a variety of sources and dates; as such,

KDFWR makes no representations regarding the

accuracy or fitness for use of the information

furnished herein.



KY







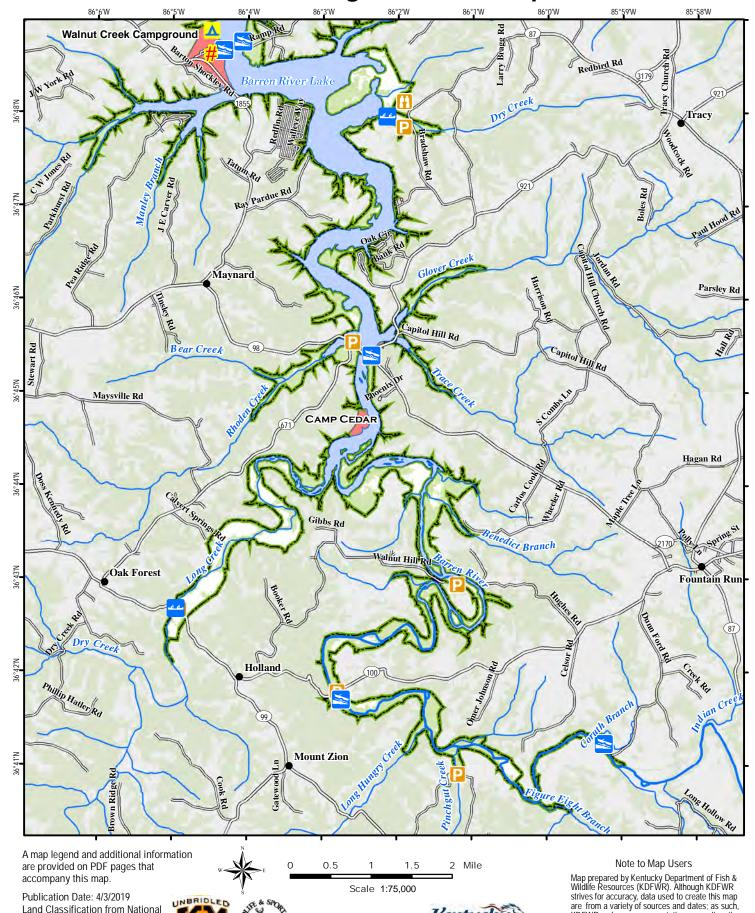
Land Classification from National

Land Cover Database 2011

Barren River Lake Wildlife Management Area Map 3

See adjoining Map 2





Kentucki

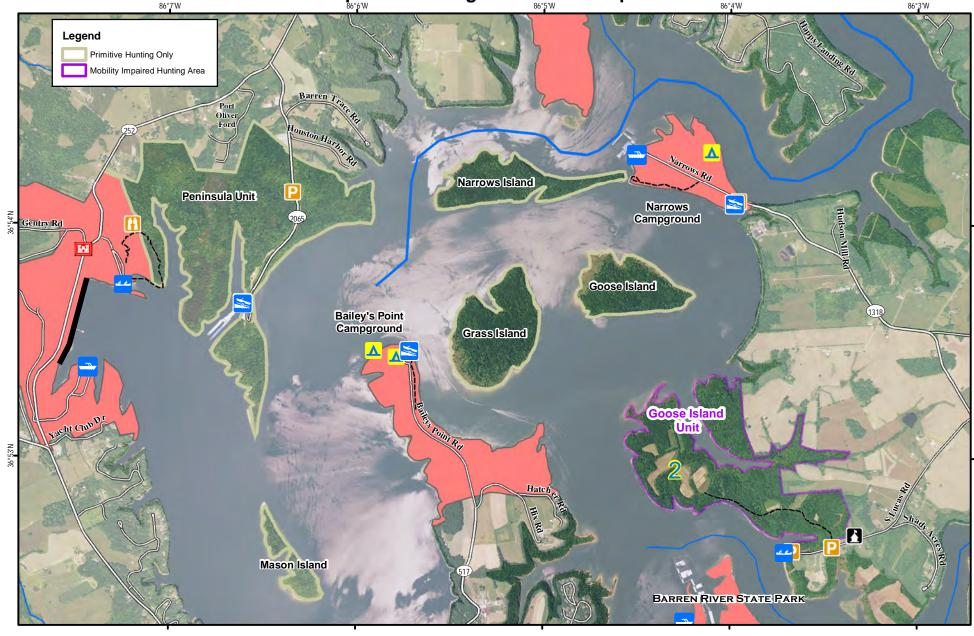
KDFWR makes no representations regarding the

accuracy or fitness for use of the information furnished herein.



Barren River Lake WMA Primitive & Mobility Impaired Hunting Areas Detail Map 4





A map legend and additional information are provided on PDF pages that accompany this map.

Publication Date: 11/30/2018 Imagery from Farm Service Agency 2016







0.5



Kentucky

Note to Map Users

Map prepared by Kenlucky Department of Fish & Wildlife Resources (KDFWR). Although KDFWR strives for accuracy, data used to create his map are from a variety of sources and dates; as such, KDFWR makes no representations regarding the accuracy of fliness for use of the information furnished herein.

Scale 1:30,000

Mile

Barren River Lake WMA Information

Public Hunting Area Location



Regional Locator



WMA Overview

Location & Size: Allen & Barren counties. WMA is 8,735 acres, Barren River Lake is 9,674 acres. **Contact:** (270) 646-5167; COE office (270) 646-

2055

Elevation: minimum 482 feet, maximum 752 feet. **Entrance GPS coordinates**: Latitude N 36.87774,

Longitude W -86.05559

Area Habitat: mostly forest: open land 13%, forest

78%, wetland 4%, open water 5%.

Directions & Description:

WMA consists of shoreline surrounding Barren River Lake. Access from US 31E and KY 87, 98, 100 and KY 252, and by lake.

Hilly to gently sloping terrain, with woodlands and cleared bottomlands maintained for wildlife.

Peninsula Unit, Grass, Goose, Mason and Narrows islands open to primitive weapons hunting only. Tailwater Campground open year-round; no camping on management area. The Dry Creek unit is the mobility impaired designated area. Boating, fishing on Barren Lake. Camping, golf, horseback riding, swimming, and lodge accommodations at nearby Barren River Lake State Resort Park.

Owned by U.S. Army Corps of Engineers.

Online Resources

Public Hunting Area users must abide by the Kentucky hunting, trapping, and fishing regulations. It is incumbent on persons using Public Hunting Areas to become familiar with these regulations. Kentucky Department of Fish & Wildlife Resources provides these regulations on our Web site at fw.ky.gov or by calling 1-800-858-1549.

Wildlife Management Area Map Notes & Legend

NOTE TO MAP USERS:

For most WMA maps the landscape is depicted using a combination of elevation contours, hillshading and a green tint indicating woodland areas that is derived from satellite imagery. On WMAs that are relatively small or have a history of surface mining aerial photography is used.

