# Salt Lick Creek, Bath County



Before



Before



During construction phase



Before



Before



During construction phase

#### Balls Fork, Knott County



Before (facing downstream)



After (facing upstream)

### Bullskin Creek, Leslie County



**Before** 



After

#### Terry's Branch, Knott County



Before (eroding banks)



After



After



After

# Red Lick Creek, Estill County



Before (erosion along right bank)



Immediately After



After (during growing season)



After (during growing season)

# North Fork KY River, Letcher County



Before (erosion of left bank)



After (immediately following completion)

#### East Fork Little Sandy River, Lawrence County



Before (view of valley and eroding channel)



Before (close up of erosion)



After (view of valley after construction)



After (close up of new stream and banks)

# Upper Laurel Creek, Lawrence County







After



After

#### Upper Tributary to Trace Creek, Boyd County



Before (small eroding stream)

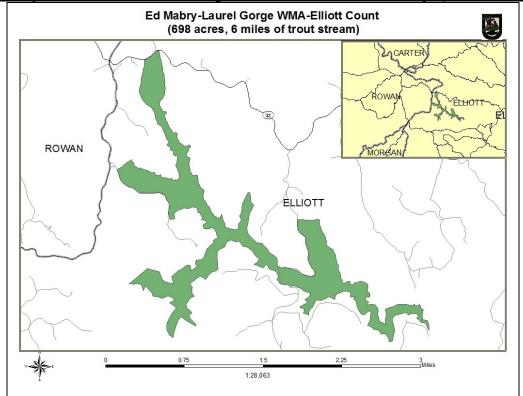


After (immediately after construction)

Property Acquired for Stream Restoration/Preservation

The Stream Team program acquires certain properties for restoration. These areas are opened to the public for regulated use as wildlife management areas.

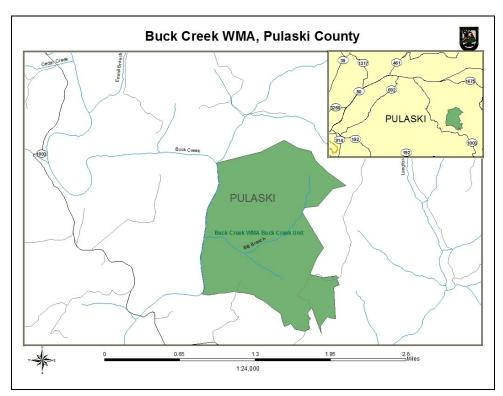
#### Ed Mabry-Laurel Creek Gorge WMA, Elliott County (698 acres)





Above: Six miles of Laurel Creek, a trout stream, run through the WMA.

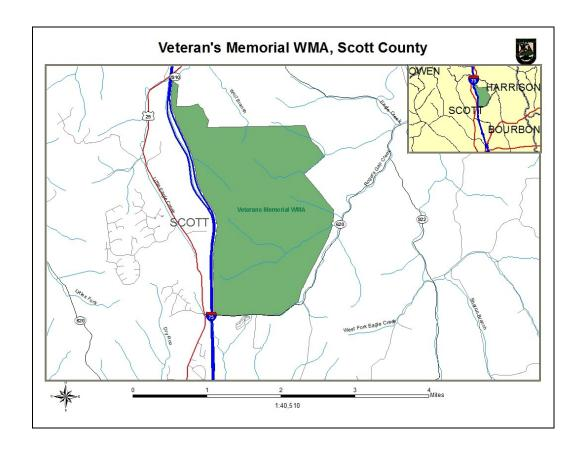
#### Buck Creek WMA, Pulaski County (850 acres)





Above: Photo of Buck Creek along boundary of the WMA.

#### Veteran's Memorial WMA, Scott County (2,500 acres)







Above: over 90,000 feet of unstable headwater streams will be restored on Veteran's Memorial WMA to reduce erosion and siltation impacts downstream, and to improve stream and wetland habitat along riparian corridors. Project targeted for 2013-2014 construction.